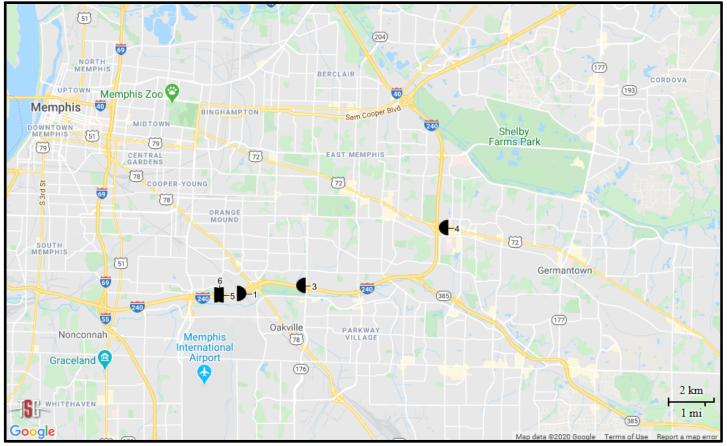
## OUTFRONT/

## **Location Map**

Black Businesses Matter Units




lcon	#	Unit	Location Description
	1	2-6542-A	S/S I-240, .1W LAMAR AVE EXIT
	2	2-8228-A	WS I-55, 1500 ft S of Shelby
	3	2-8247-A	NS I-240, .1W of Getwell
	4	2-8359-A	S/L Poplar Ave. 1500' e/o 1-240
	5	2-8369A	N/L I-240 2500 ft e/o Airways
	6	2-8370A	N/L I-240 2500 ft e/o AIRWAYS

#### Media

Digital Bulletins	
Digital Bulletins	

#### Market

Memphis Memphis Memphis Memphis Memphis BOARD #ADDRESS2-6542 DigitalS/S I-240, .1W LAMAR AVE EXIT F/W





This highly visible high impact digital unit is located on the South loop of I-240, which serves as the main thoroughfare for motorists of the heavily populated suburban areas of Memphis to the downtown business and entertainment district as well as Memphis international Airport. This high profile unit reaches over 100,000 people daily.

OUTFRONT/

BOARD #ADDRESS2-8228 DigitalWS I-55, 1500 ft S of Shelby F/S





This key unit is located on the I-55 corridor reaching commuters traveling from the Desoto county, fastest growing county in Mississippi. This strong read is in an area with very limited inventory, and is positioned at the Tennessee / Mississippi Stateline.

BOARD # ADDRE 2-8247 Digital NS I-

ADDRESS NS I-240, .1W of Getwell F/E






RHR digital unit located on the south loop of I-240 just past the Getwell Road exit. The south loop of Interstate 240 is the heaviest traveled interstate in the city. This high impact unit reaches all traffic heading west towards I-55 and Downtown Memphis. Also located minutes from the Memphis International Airport.



3770 Cherry Rd, Memphis, TN 38118-6304 | (901) 523-1040

### BOARD # ADDRESS 2-8359 Digital S/L Poplar Ave. 1500' e/o 1-240 F/E




18+ Weekly Imp: 190,544 Size: 14'x48' Area: Germantown Zip Code: 38119 Latitude: 35.103019 Longitude: -89.866895 **Spot/Loop:** 8 sec/64 sec Full Motion: No Spec Sheet: D-B1 geopath ID#: 30776072 Notes: OUTFRONT Media will only deliver a close-up proof of performance photo of this unit.

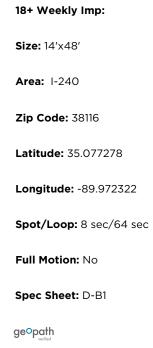


Iconic unit on Poplar Avenue located directly above 5 star Restaurant River Oaks. Poplar Avenue is the highest demanded surface street in the city with numerous restaurants and businesses located close by. This unit also sits in the high end affluent zip code 38120 and is just east of the I-240 exit ramp.



BOARD #ADDRESS2-8369 DigitalN/L I-240 2500 ft e/o Airways F/E







3770 Cherry Rd, Memphis, TN 38118-6304 | (901) 523-1040

OUTFRONT/

#### BOARD # ADDRESS N/L I-240 2500 ft e/o AIRWAYS F/W 2-8370 Digital





3770 Cherry Rd, Memphis, TN 38118-6304 | (901) 523-1040

# 18+ Weekly Imp: Size: 14'x48' Area: I-240 Zip Code: 38116 Latitude: 35.077278 Longitude: -89.972322 Spot/Loop: 8 sec/64 sec Full Motion: No Spec Sheet: D-B1

OUTFRONT/